

## **VIKRAM REALLIFE**

# **MODEL PAPER - 2**



SOCIAL STUDIES
Time: 3 hrs 15min.]

[Max. Marks: 100

Inct		

- s 1. 15 Minutes are allotted for reading the question paper in addition to 3.00 hours for writing the answers.
  - 2. All answers should be written in the separate answer booklet.
  - 3. There are four sections in the questions.
  - 4. There is internal choice in Section IV.

## SECTION - I

 $(12 \times 1 = 12 \text{ M})$ 

**Note**: 1. If any question is answered more than once in this section, the earlier answer will only be considered.

- 2. Answer all the questions.
- 3. Each question carries 1 mark.
- 1. Consider the following statements.

The main aim of nuclear power plant in Kudankulam.

- i) To generate nuclear power to meet the growing needs.
- ii) To kill the more acquatic life.

#### Which of the above statements is correct?

- A) (i) only
- B) (ii) only
- C) both (i) and (ii) D) None of these
- 2. Consider the following statement and pick the correct one.

"While service sector has grown, all service sector activities are not growing equally".

- A) Service sector has not yet grown.
- B) Service sector activities are all not grown.
- C) Eventhough the service sector grown, all its activities are grown unequally.
- D) All the above.

#### 3. The reason for calling the Himalayan rivers as perennial rivers is

- A) they rise in the peninsular plateau.
- B) they do not flow into 'V' shaped valleys.
- C) they flow continuously.
- D) they get water from rain as well as from melting of snow.
- 4. This is true regarding the early man.
  - a) He did not practice agriculture.
  - b) He led a sedentary life style.
  - A) a is correct

B) b is correct

C) Both a and b are correct

D) Both and b are wrong

5. Find the correct set of matching.

Group - A

Group - B

- 1) Persian wheel
- ) a) Irrigation

2) Dairy

- ( ) b) Non-agricultural activity
- 3) Tube wells
- ) c) Rajasthan
- A) 1-a, 2-b, 3-c

B) 1-c, 2-b, 3-a

C) 1-c, 2-a, 3-b

D) 1-b, 2-a, 3-c

10th \* Social Studies \* AP

1

MP - 2

- 6. Which soil is more in Midnapore?
- 7. Identify the person, who has the relation with 20<sup>th</sup> century.



8. Observe the picture and answer the question.



Identify the person in the picture who played a key role in the freedom movement of India.

- 9. Which of the following is correct?
  - 1. Indian constitution provides single citizenship to all Indians.
  - 2. No scope for the amendment of Indian constitution.
  - A) Only 1
- B) Only 2
- C) Both 1 & 2
- D) Both 1 & 2 are incorrect
- 10. Arrange the countries from North to South.

Zimbabwe

Egypt

Nigeria

South Africa

- 11. "I have a dream" who said these words?
- 12. Who amongst the following is not involved in the West Asian crisis?
  - a) Egypt
- b) Indonesia
- c) Britain
- d) Israel

SECTION - II

 $(8 \times 2 = 16 \text{ M})$ 

Note: 1. Answer all questions.

- 2. Each question carries 2 Marks.
- 13. Contribution of organised and unorganised sectors.

Sector	Contribution (% of total)		
	Employment	Gross Domestic Product	
Organised	8	50	
Unorganised	92	50	
Total	100	100	

Q. Read the above table and answer the following question.

On which sector most of the Indian workers depend on?

- 14. What is the aim of Chipko movement?
- 15. The rise of 2°C in average temperature results in a rise of one meter in sea level by early next century.

Write any two slogans on the control of global warming.

- 16. Which states share the drainage of Ganges?
- Arrange the following incidents in Chronological order.
   Long March, Japan invaded China, Peking University was established in China.

10th \* Social Studies \* AP

2

MP - 2

- 18. Write two slogans on the necessity of peace.
- 19. What is the two nation theory?
- 20. Name the agreement signed between India and China.

SECTION - III

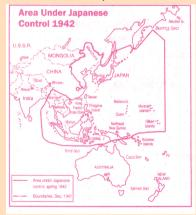
 $(8 \times 4 = 32 \text{ M})$ 

Note: 1. Answer all the questions.

- 2. Each question carries 4 Marks.
- 21. Create a table to describe major river systems in India with the following rivers and items Ganga, Indus, Godavari, Krishna, and their direction of flow, countries through which it flows, and relief features of the areas.
- 22. List out the reasons why the people have been migrating from your area.
- 23. How would flexibility in labour laws help companies?
- 24. Identify the picture and write about the theme of the picture.



- 25. How do you think the Legal Services Authority would help the people in seeking legal aid?
- 26. What suggestions do you give to maintain friendly relations with neighbouring countries?
- 27. "The 73<sup>rd</sup> Constitutional Amendment is useful for Local Self Government". Explain reasons.
- 28. Observe the given map and answer the questions.:



- a) What is Dutch East India called now?
- b) Which Chinese region was under control of Japan?

SECTION - IV

 $(5 \times 8 = 40 \text{ M})$ 

Note: 1. Answer all the questions.

- 2. Answer any one from internal choice of each question.
- 3. Each question carries 8 Marks.
- 29. "The Indian agriculture depends completely on the monsoon." Describe the cycle of the monsoon patterns.

10th \* Social Studies \* AP

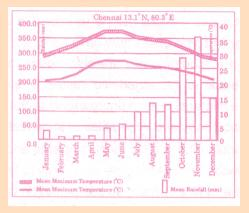
3

MP - 2

(OR)

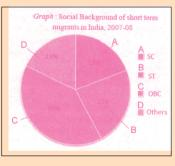
Analyse a week's food habit of your family. Create a table to explain nutrition elements included in it.

30. Observe the following graph and analyse it.



(OR)

Observe the given pie chart and answer the question that follows.



(OR)

31. The world was divided into "the west" which was experiencing economic growth and "the Rest" whose acute backwardness was worsened by colonial exploitation by the west."

Read the above passage and interpret it.

(OR)

In what ways were Jews persecuted during the Nazi Germany ?Do you think in every country some people are differentiated because of their identity ?

32. What were the major changes in political system after 1967 elections?

(OR)

Write about people's welfare schemes started by present Governments.

33. A) Mark the following on the outline map of India.

a) 1) Mumbai

2) Odisha

3) River Indus

4) River Luni

(OR)

**b)** 1) Kulu valley

2) Mt-K<sub>2</sub>

3) River Mahanadi

4) Kudankulam

B) Mark the following on the outline map of World.

a) 1) Srilanka

2) Rome

3) Mediterranean

4) Geneva

(OR)

b) 1) Delhi

2) Greece

3) Uzbekistan

4) Mongolia